

Figure 32: Item 8 - Existing Land Reservation Acquisition Map (LRA)

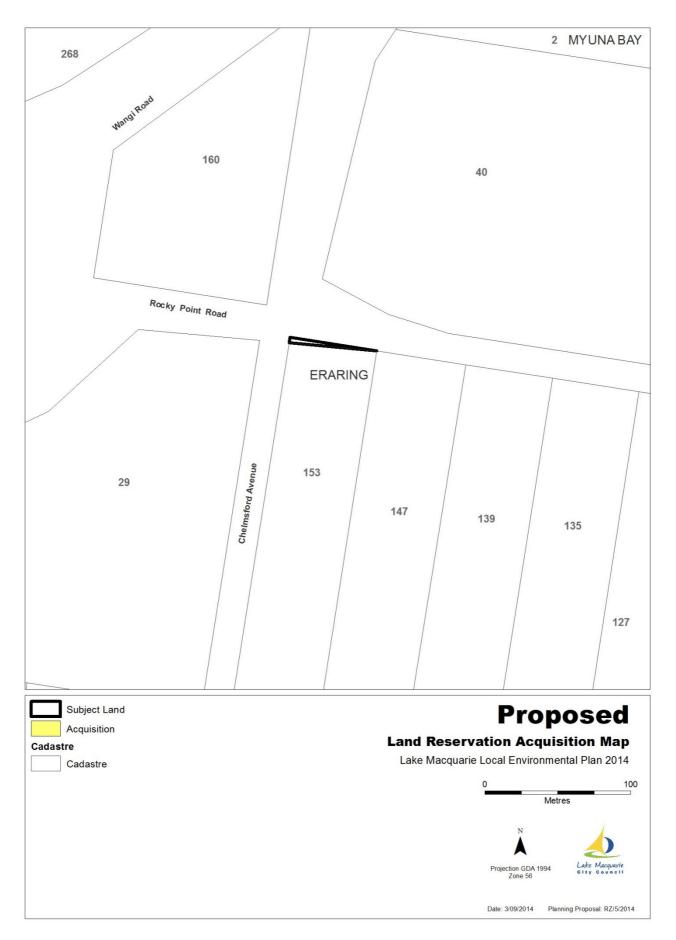


Figure 33: Item 8 - Proposed Land Reservation Acquisition Map (LRA)

<u>Item 9: Multiple lots on Ellis St, Keightley St, Wood Street and Sweetland St, WYEE POINT</u>

The following maps illustrate the proposed amendments to LMLEP 2014:

- Figure 34: Item 9 Aerial photograph of subject land
- Figure 35: Item 9 Existing Land Zoning Map (LZN)
- Figure 36: Item 9 Existing Land Reservation Acquisition Map (LRA)
- Figure 37: Item 9 Proposed Land Reservation Acquisition Map (LRA)



Figure 34: Item 9 - Aerial photograph of subject land



Figure 35: Item 9 - Existing Land Zoning Map (LZN)

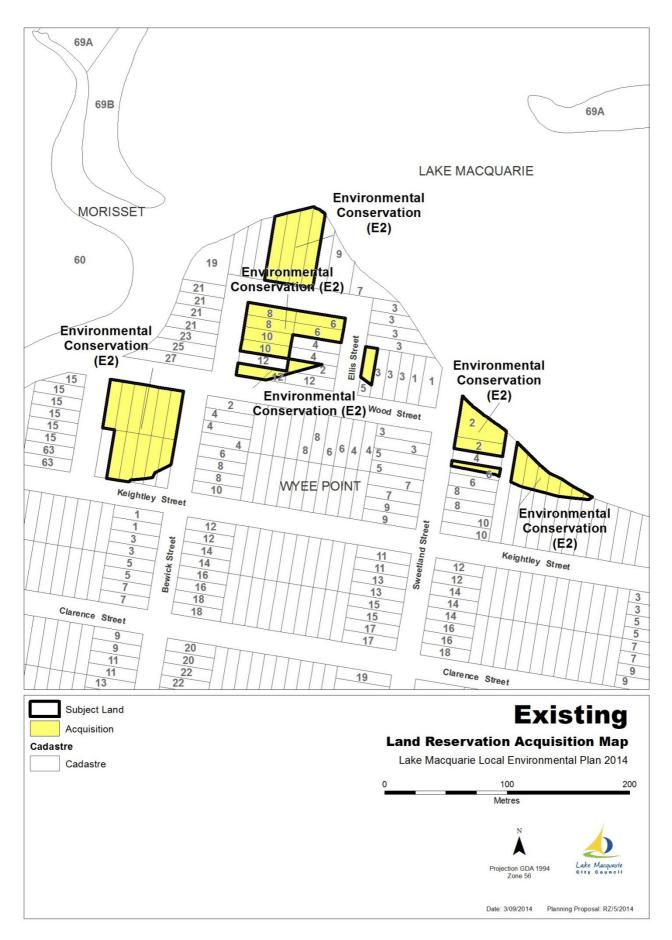


Figure 36: Item 9 - Existing Land Reservation Acquisition Map (LRA)

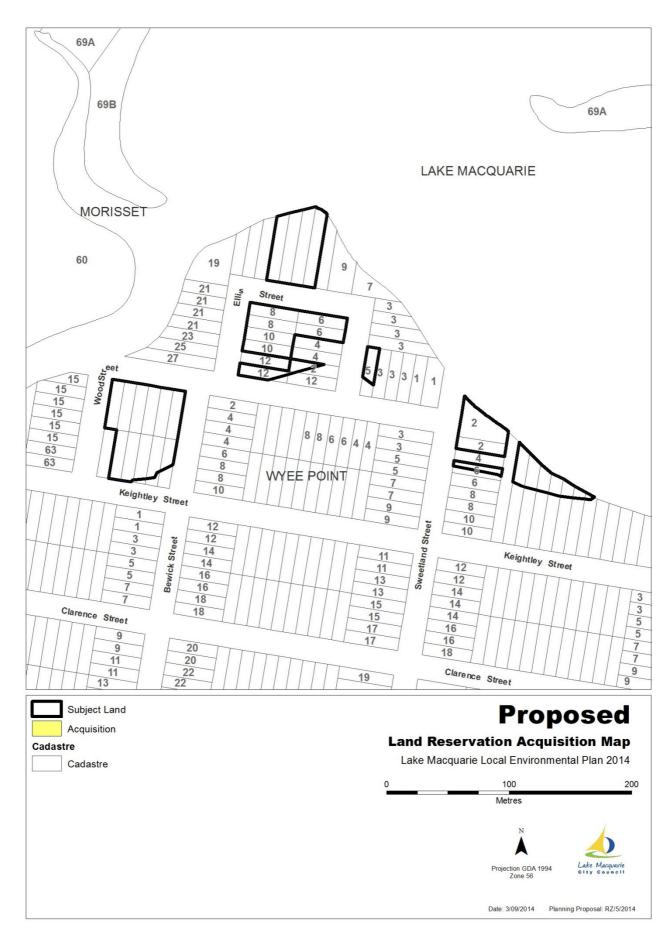


Figure 37: Item 9 - Proposed Land Reservation Acquisition Map (LRA)

Item 10: 135 Dora Street, MORISSET

The following maps illustrate the proposed amendments to LMLEP 2014:

- Figure 38: Item 10 Aerial photograph of subject land
- Figure 39: Item 10 Existing Land Zoning Map (LZN)
- Figure 40: Item 10 Existing Land Reservation Acquisition Map (LRA)
- Figure 41: Item 10 Proposed Land Reservation Acquisition Map (LRA)



Figure 38: Item 10 - Aerial photograph of subject land

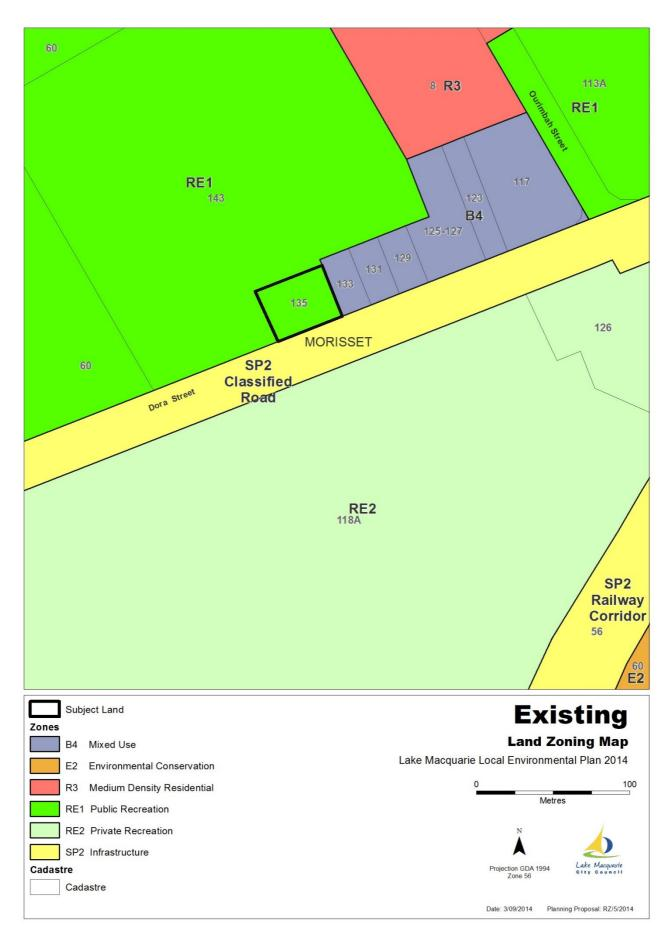


Figure 39: Item 10 - Existing Land Zoning Map (LZN)

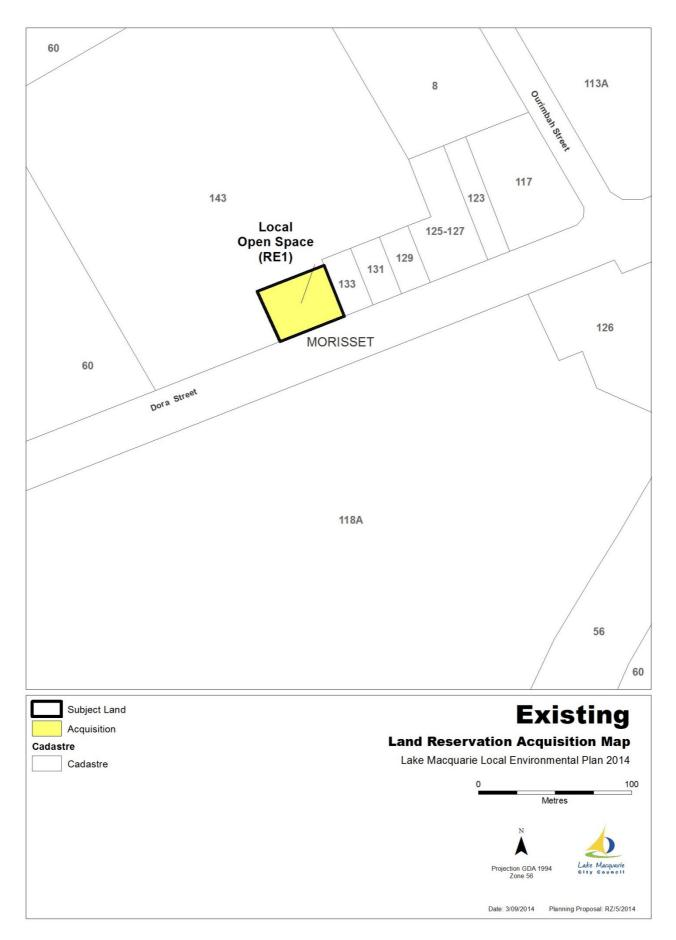


Figure 40: Item 10 - Existing Land Reservation Acquisition Map (LRA)

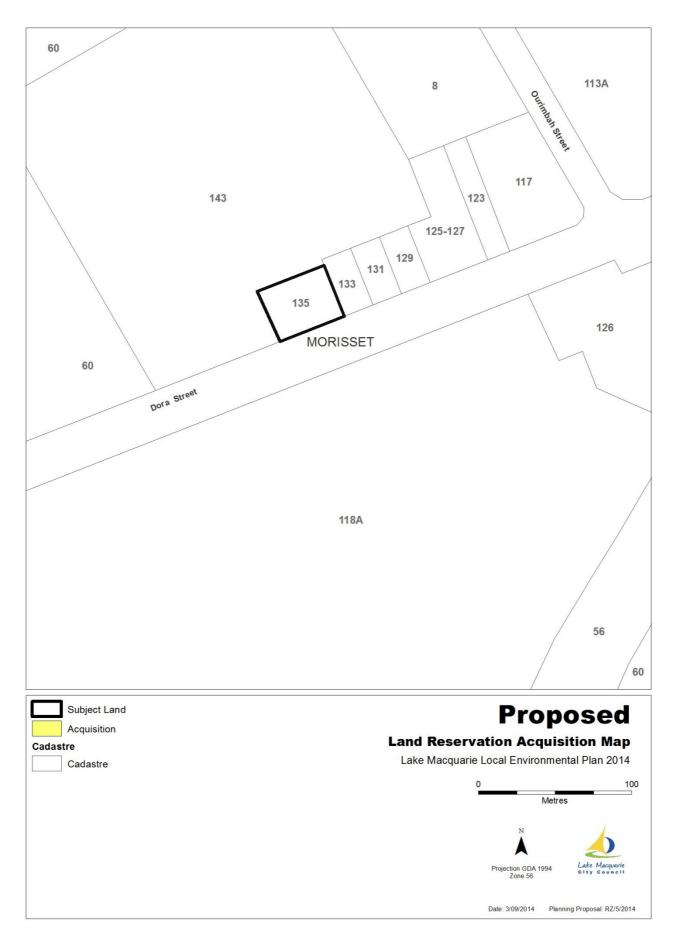


Figure 41: Item 10 - Proposed Land Reservation Acquisition Map (LRA)

Item 11: 132 Wattagan Road, MARTINSVILLE

The following maps illustrate the proposed amendments to LMLEP 2014:

- Figure 42: Item 11 Aerial photograph of subject land
- Figure 43: Item 11 Existing Land Zoning Map (LZN)
- Figure 44: Item 11 Proposed Land Zoning Map (LZN)
- Figure 45: Item 11 Existing Land Reservation Acquisition Map (LRA)
- Figure 46: Item 11 Proposed Land Reservation Acquisition Map (LRA)
- Figure 47: Item 11 Existing Height of Buildings Map (HOB)
- Figure 48: Item 11 Proposed Height of Buildings Map (HOB)
- Figure 49: Item 11 Existing Lot Size Maps (LSZ)
- Figure 50: Item 11 Proposed Lot Size Maps (LSZ)

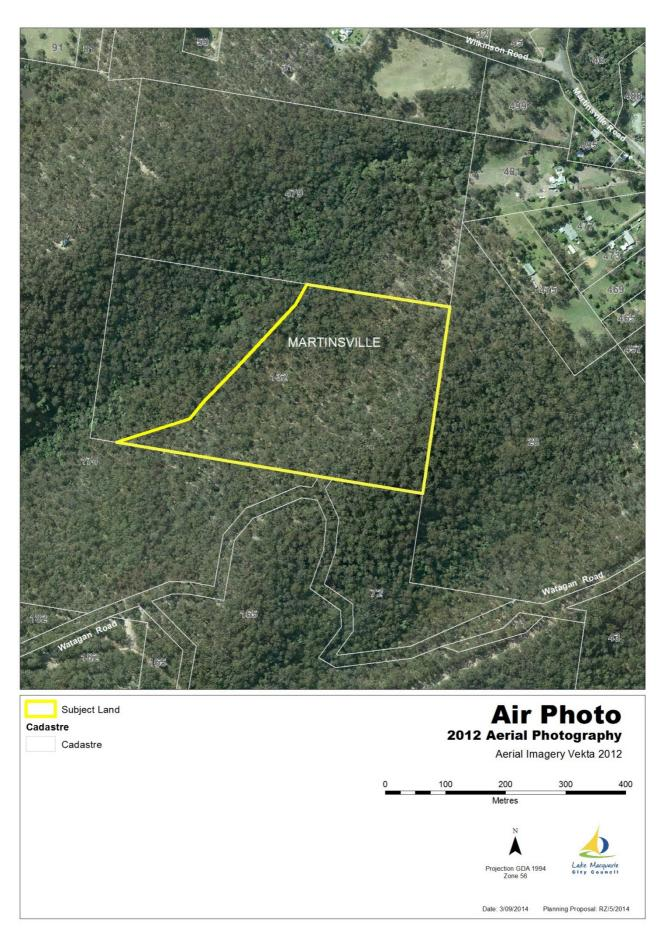


Figure 42: Item 11 - Aerial photograph of subject land

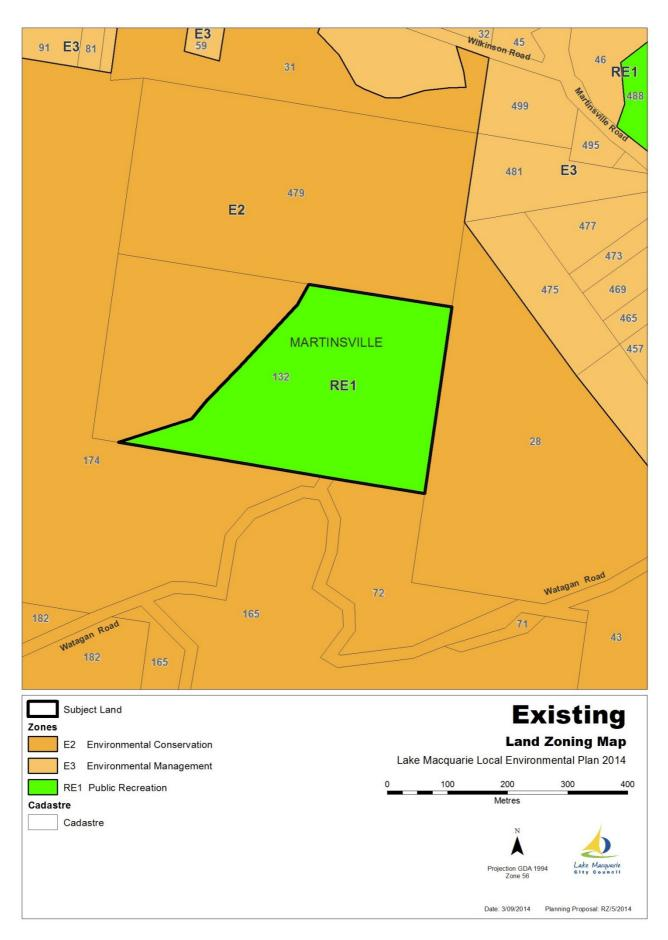


Figure 43: Item 11 - Existing Land Zoning Map (LZN)

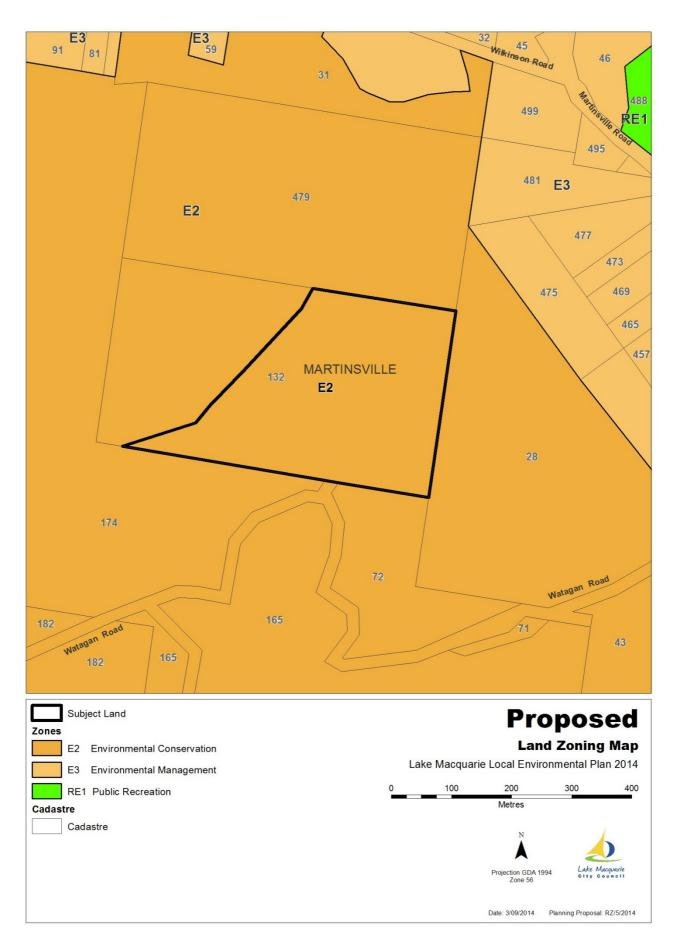


Figure 44: Item 11 - Proposed Land Zoning Map (LZN)

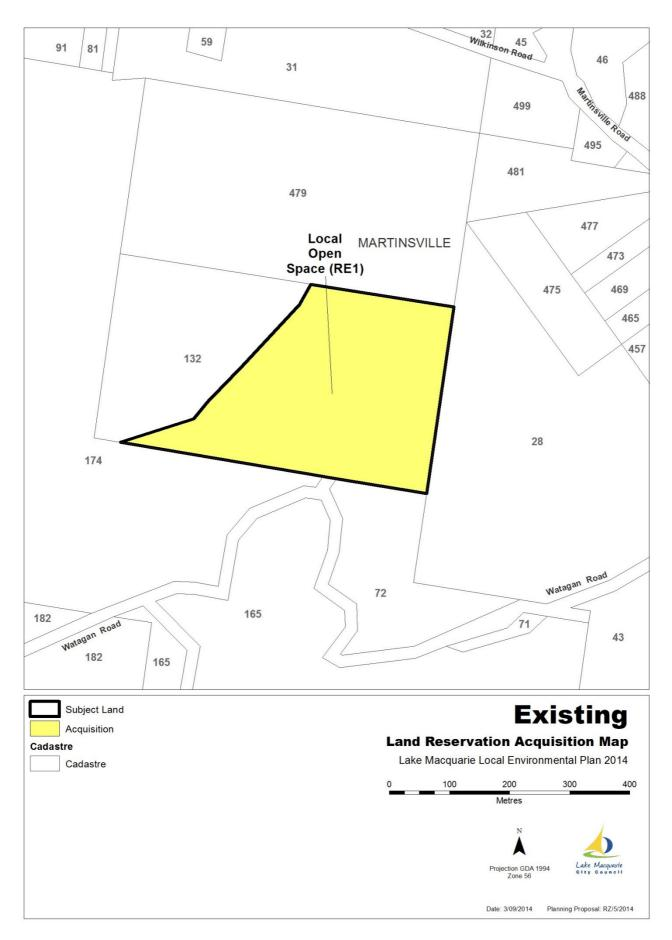


Figure 45: Item 11 - Existing Land Reservation Acquisition Map (LRA)

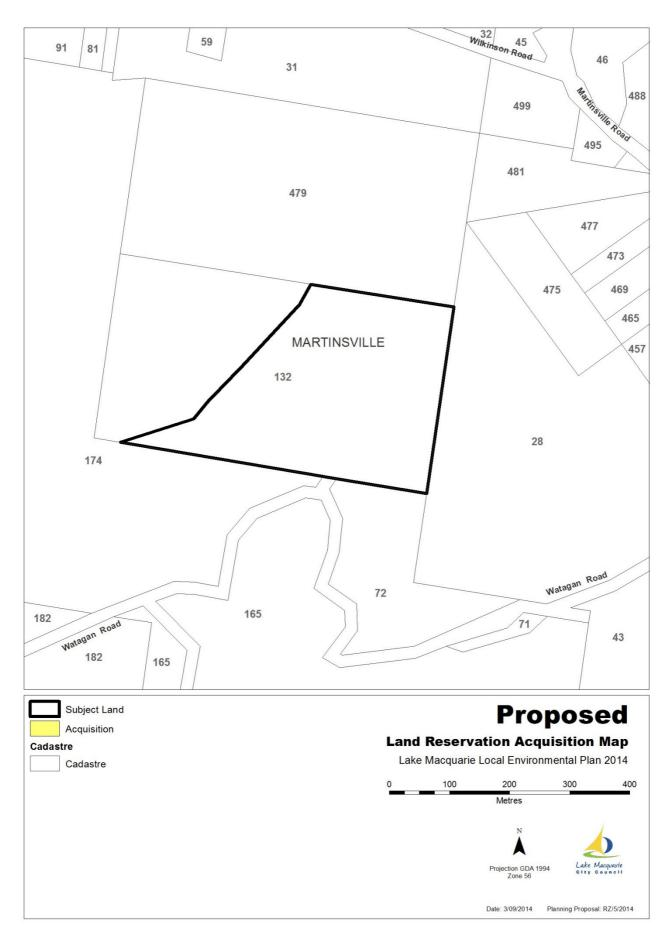


Figure 46: Item 11 - Proposed Land Reservation Acquisition Map (LRA)

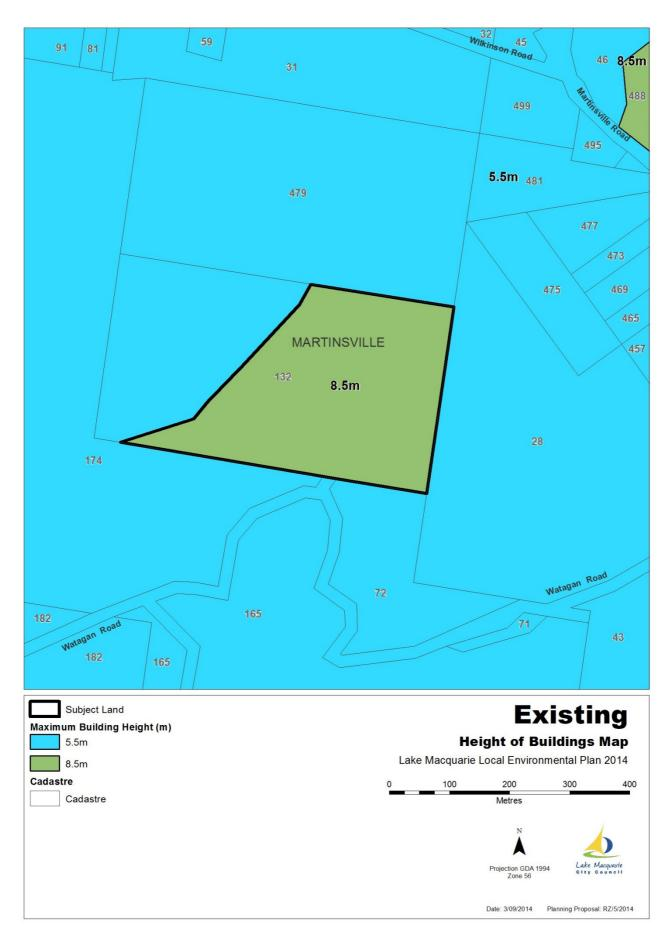


Figure 47: Item 11 - Existing Height of Buildings Map (HOB)

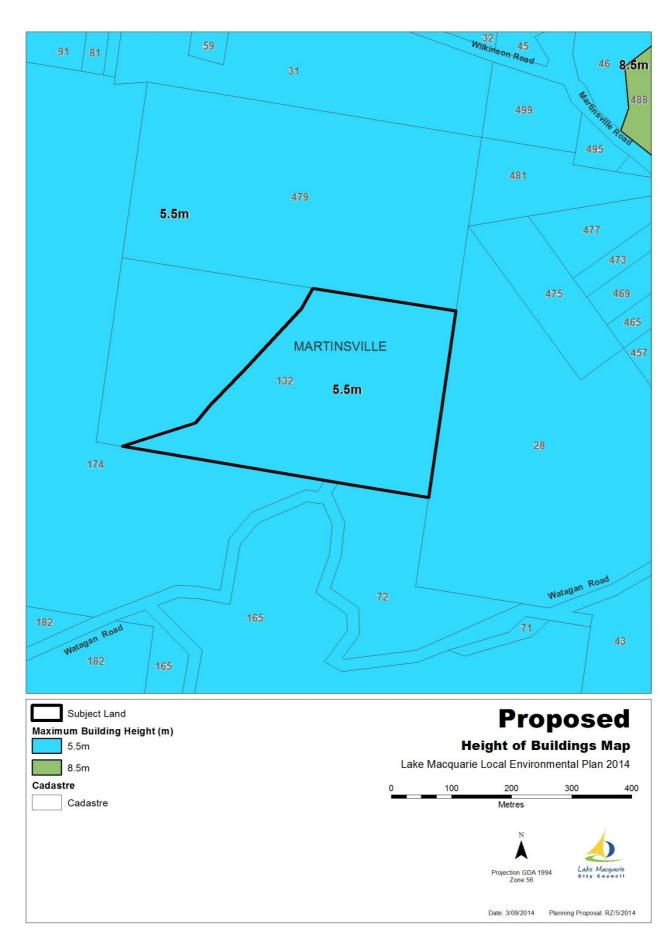


Figure 48: Item 11 - Proposed Height of Buildings Map (HOB)

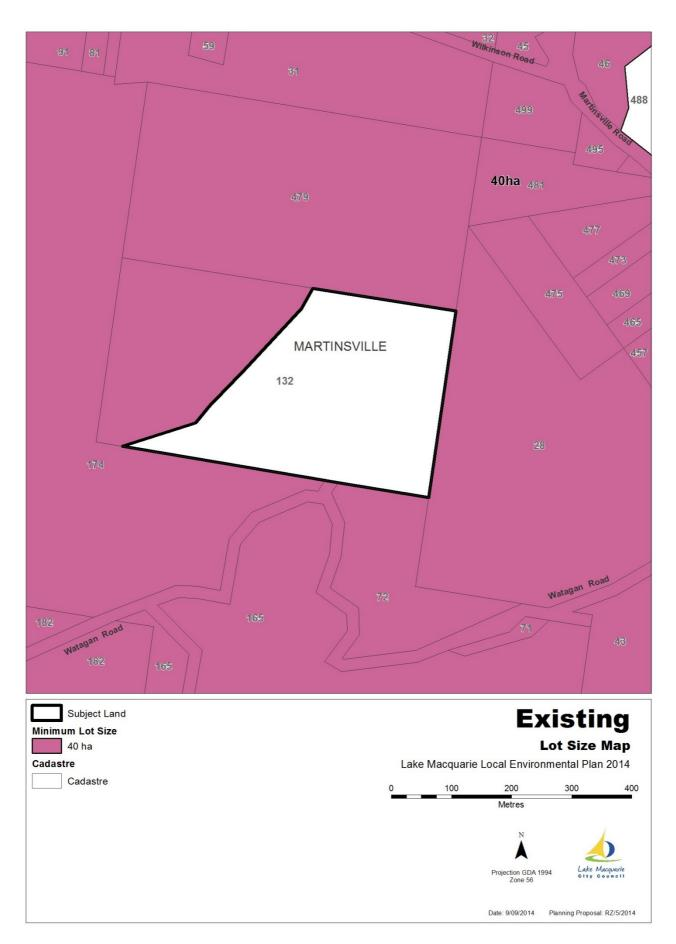


Figure 49: Item 11 - Existing Lot Size Maps (LSZ)